


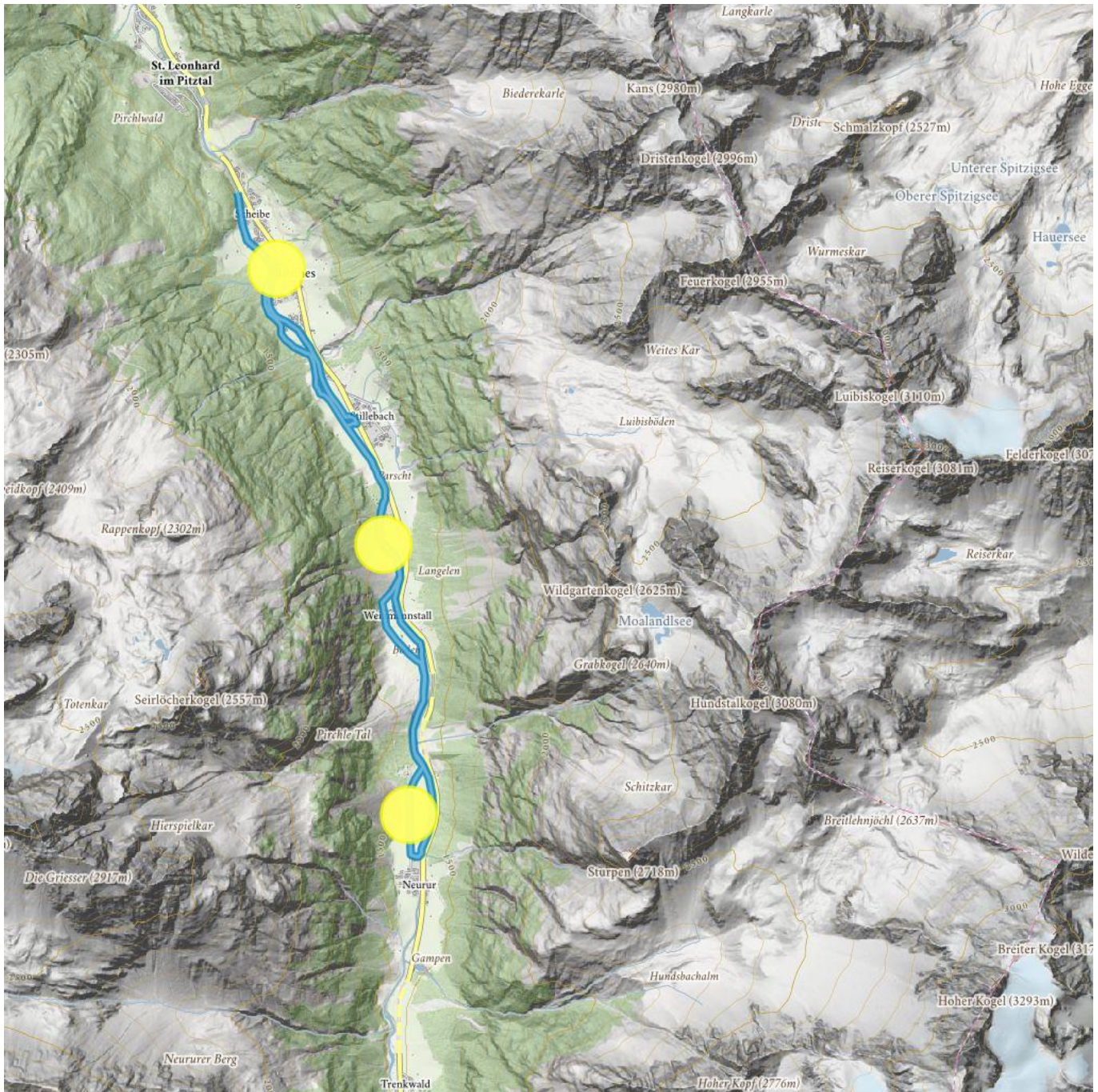
Neururer cross-country skiing trail


Elevation gain
97 m

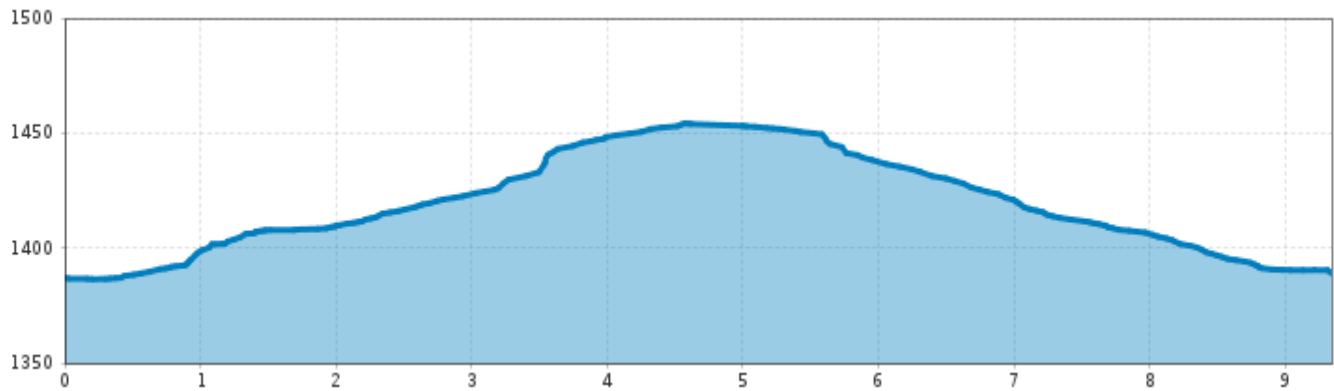

Highest point
1455 m


Route length classic
9,5 km


Route length skating
9,5 km



Neururer cross-country skiing trail



Information

Starting point **Hamlet Scheibe**

Finishing point **Hamlet Scheibe**

Skating

Klassisch

Public transport

Take the bus till the bus stop Scheibe.

Description

After the start in Scheibe this cross-country skiing trail meanders along the waterfall circular route and then continues on the valley cross-country trail to Neurur. After a little loop return to your starting point via the same route. The impressive view of the frozen Klockele waterfall makes this trail a truly great "nature experience".

 Impressions

