Klausboden circular walk

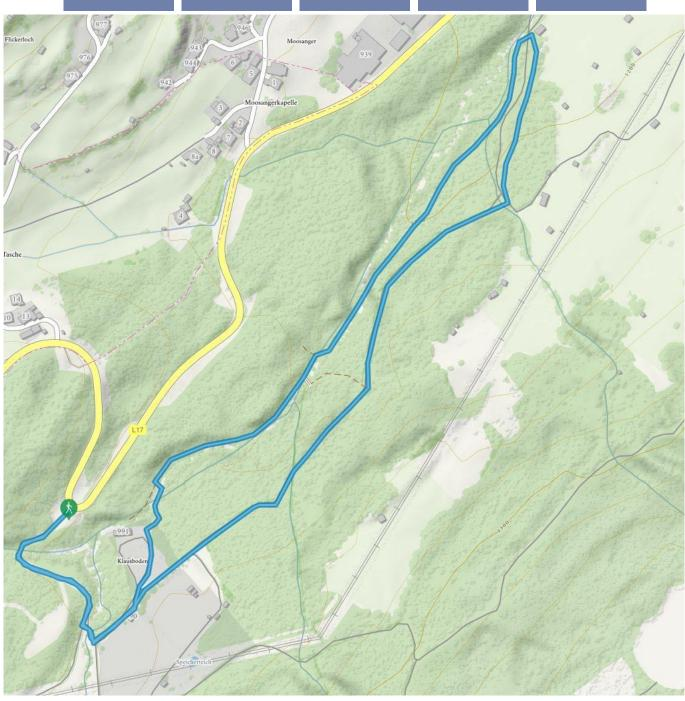




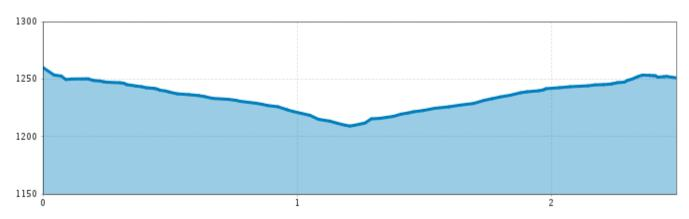






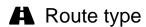


Klausboden circular walk



1 Information

Starting point Car park Klausboden
Finishing point Car park Klausboden
Path surface forest path, track



Circular hike

S Family hike

Getting there

Take the bus till the bus stop Piller Taschen. Walk 500 m down the road, then you reach the starting point. Fot hte arrival with the car use the car park Klausboden.



After the bridge turn left in the direction of Matzlewald. After the sawmill turn left down to the river and then follow the signposts of "Klausboden-Runde" until you return to your starting point.

There is also a shortcut that turns off the hiking trail along the river to the right and that is signposted "Klausboden-Route-Abkürzung [Klausboden circular walk shortcut]. Walking time: approximately 30 minutes.

Impressions









