Leins circular route

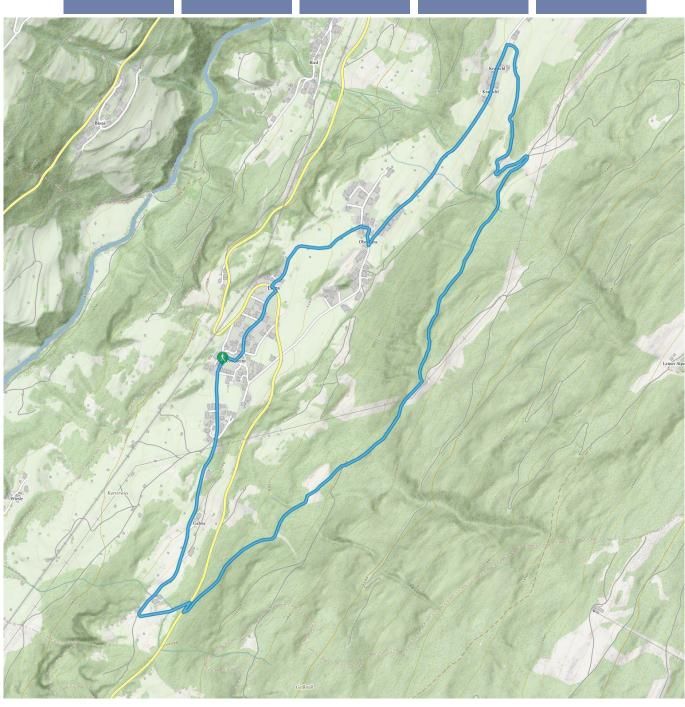




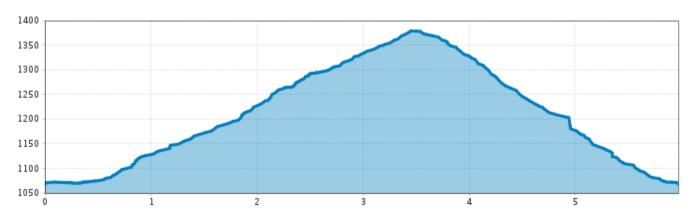








Leins circular route



1 Information

Description

Starting point Church in Leins

Finishing point Church in Leins

Path surface asphalt, path

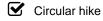
Starting point: Church in the hamlet of Leins. The track leads left to the bus stop.

From there continue walking on a farm track to Oberleins. Following this, walk along the

road to Krabichl. Then follow a forest road to the right until you reach a large meadow (approx. 1 the crossroads to the catered mountain hut Leiner Alm turn right down the hill to the Leiner Mühle

and continue to walk to Gabne and back to the church square.

A Route type



Getting there
Take the bus till the bus stop
Leins Feuerwehr. For the arrival
with the car use the car park
Kirche Leins.

Impressions

