Circular route Wald - Hohenegg - Wald

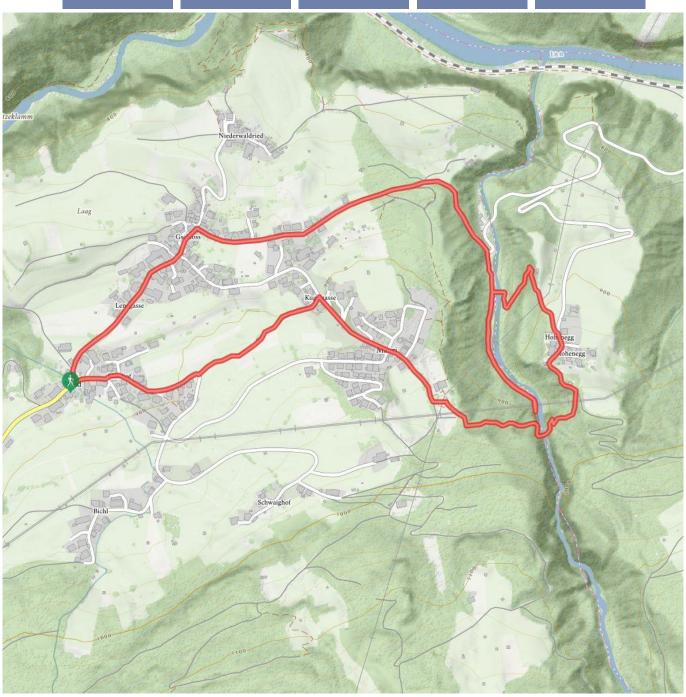


Elevation loss 190 m

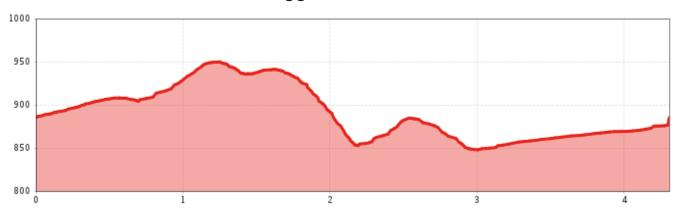








Circular route Wald - Hohenegg - Wald

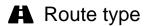


1 Information

Starting point car park Volksschule Wald

Finishing point car park Volksschule Wald

Path surface asphalt, track



Circular hike

Getting there

Take the bus till the bus stop Wald Feuerwehr. For the arrival with the car use the car park Volksschule Wald.



ATTENTION: The path to the Walder waterfall is currently closed. (Status as of 10.04.2024)

Starting point: Church in the hamlet of Wald. Follow the path to the left of the church. When you reach the first bend, a steep path forks off to the left to the hamlet of Oberwaldried. Continue past the sports grounds and keep left to cross the Walderbach brook to get to the hamlet of Hohenegg (Erdpyramiden, engl. 'earth pillars') For the way back turn left at the chapel and follow a picturesque track to the Walderbach stream, visit the waterfall – the 10 minute detour is well worth it – and follow the country road for the last stretch to return to the starting point.

Impressions

