Hike to Waldweiher pond

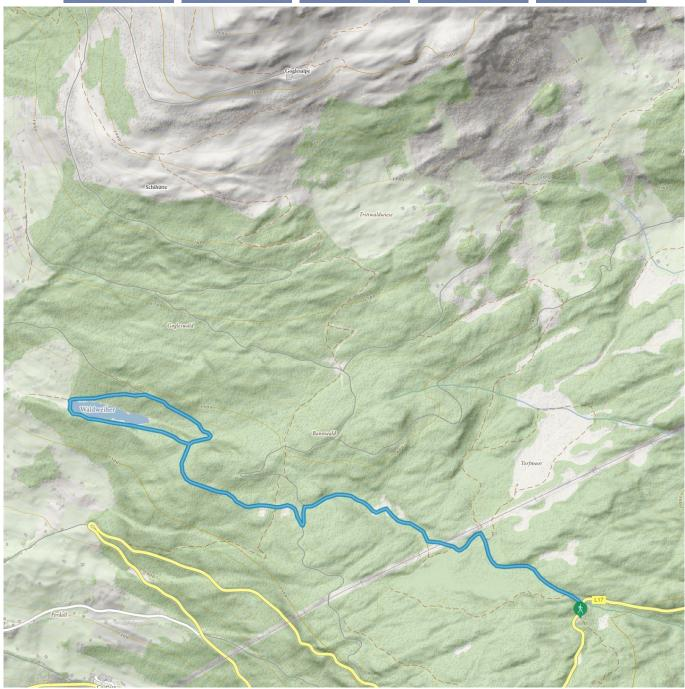




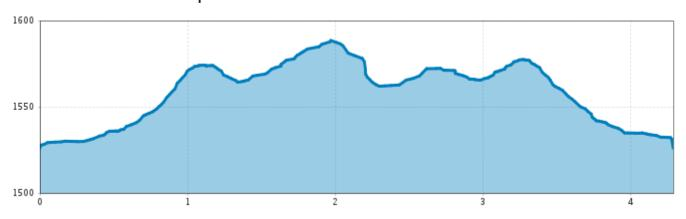






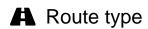


Hike to Waldweiher pond



1 Information

Starting point car park Piller Moor
Finishing point car park Piller Moor
Path surface forest path, track



Circular hike

S Family hike

Getting there

Take the bus till the bus stop Abzw. Piller Moor.



From the starting point hike to Piller Moor until you reach the fountain. Then follow the signposts to Waldweiher via forest roads and idyllic steep forest paths to this natural gem, the Waldweiher pond. Follow the trail around the pond until you reach the forest road. Return to your staring point via the same route on the last section.

Impressions









