Eggmahd circular walk

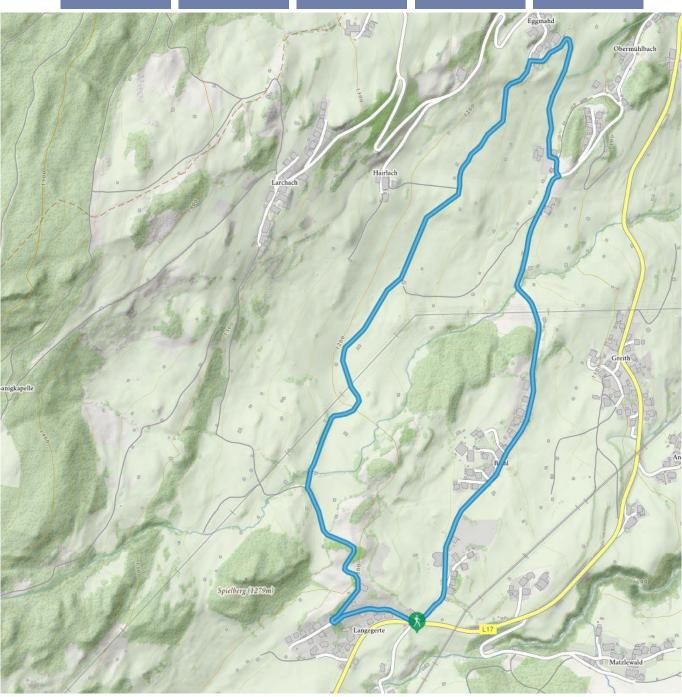




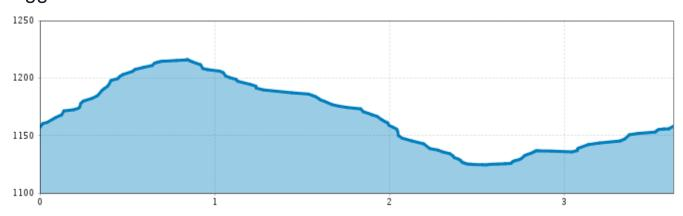






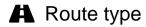


Eggmahd circular walk



1 Information

Starting point car park Mühlhoppen
Finishing point car park Mühlhoppen
Path surface asphalt, field path



Circular hike

Family hike

Hike suitable for prams

Getting there

Take the bus till the bus stop Wenns Langegerte. For the arrival by car use the car park Mühlhoppen.



From the starting point walk along the tarmac road for ca. 300 metres. Then continue to walk on the forest road and follow the signposts "Rundwanderweg Eggmahd" and turn right. Take in wonderful panoramic views of the Tschirgant, Sechszeiger – Hochzeiger summits with the town of Jerzens. Follow this trail until you reach Eggmahd and then turn right in the direction of Obermühlbach. Please note that there are large rocks on the last 100 metres. A broad tarmac road takes you past the small hamlet Bichl and back to the starting point Langegerte.

Alternatively you can hike to the catered mountain huts Larcher Alm and Galfun Alm from Eggmahd which takes approximately 2 hours from there.

Impressions









