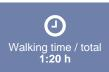
Old road to Arzl

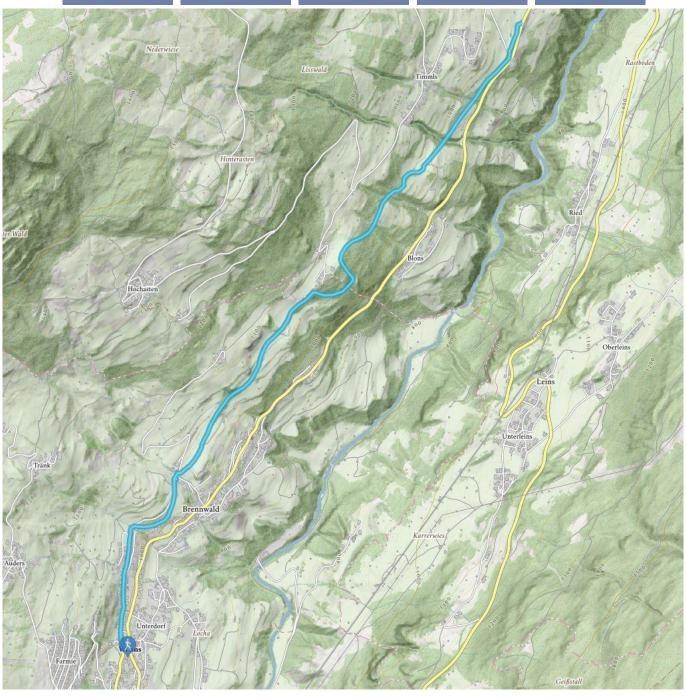




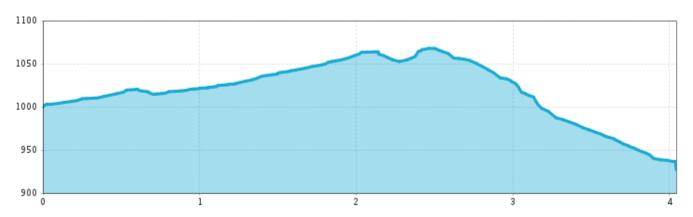








Old road to Arzl





Information

Starting point

Bus stop Wenns Pitztaler Hof or Wenns Gemeindezentrum (civic centre)

Finishing point Turn-off Timls

Path surface Winter hiking path

Getting there

Take the bus till the bus stop Wenns Pitztaler Hof or Wenns Gemeindezentrum (civic centre). For the arrival by car you can use the car park Churchhall free of charge (ca. 5 min - 300 m from starting point).



Description

Starting point is the bus stop Wenns Pitztalerhof or Wenns Gemeindezentrum. With the Regio Bus Pitztal or within 5 minutes walking from the parking space Mehrzwecksaal you will reach the starting point. Follow the turn-off in the direction Siedlung towards Klöfles. There you take the forest path or rather winter hiking path towards Arzl. Once there you can either comfortably return to the starting point on the Pitztal Regiobus or return by the same route. Walking time from Wenns to the Timls turno is approx. 1.2 hrs

Impressions

