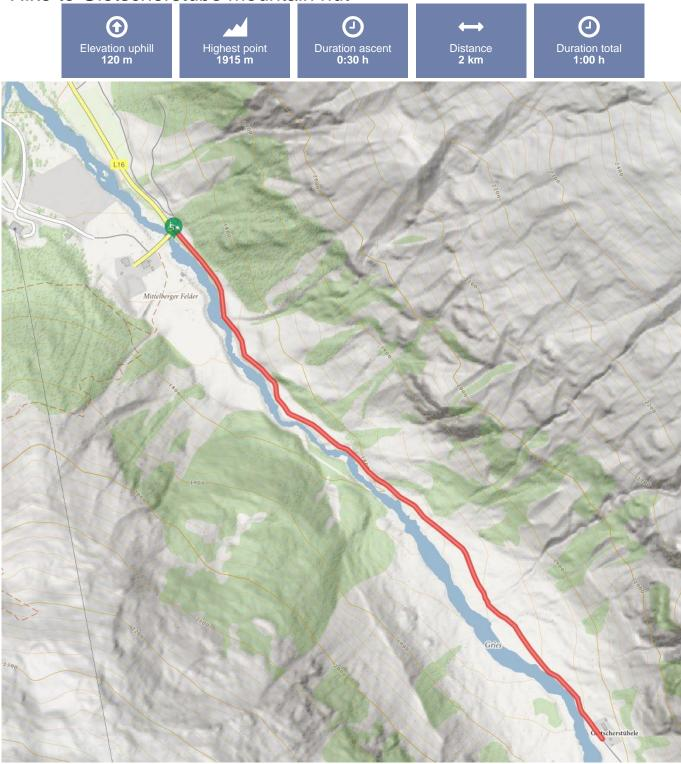
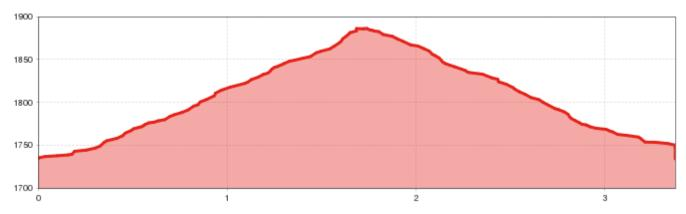
Hike to Gletscherstube mountain hut



Hike to Gletscherstube mountain hut



Information

Elevation downhill	120
Best season	May till October
Starting point	Car park Mittelberg
Destination point	Car park Mittelberg
Path surface	broad service road

Parking

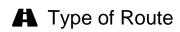
Parking is available at the Mittelberg car park. This is a gravel parking area which is not marked with any ground markings.

Arrival, public transport Take the bus till the bus stop Mittelberg.

Public toilet available

The anteroom of the toilet is accessible by mounting one step, however, the toilet cubicle door cannot be accessed as its door opens to the inside and it can therefore not be locked.

Suitable for wheelchairs Wheelchair accessible



Swiss Trac Tour



Name Ortsinformation Mandarfen Street / number Mandarfen 62 Zip code 6481 Town St. Leonhard im Pitztal Phone +43541486999 E-Mail info@pitztal.com



Swiss-Trac Tour:

Use the car park at the end of the valley in Mittelberg, where a broad service road leads up to the catered mountain hut "Gletscherstube" on 1,926 m. The path to "Gletscherstube" is approx. 2 km long and is manageable with the Swiss-Trac in ca. 30 min. You can admire the end of the valley from the sun terrace. The anteroom of the toilet is accessible by mounting one step, however, the toilet cubicle door cannot be accessed as its door opens to the inside and it can therefore not be locked. Altitude difference: ca. 120m, maximum gradient 5°



Impressions









