Pitztal Alpine Pasture Route

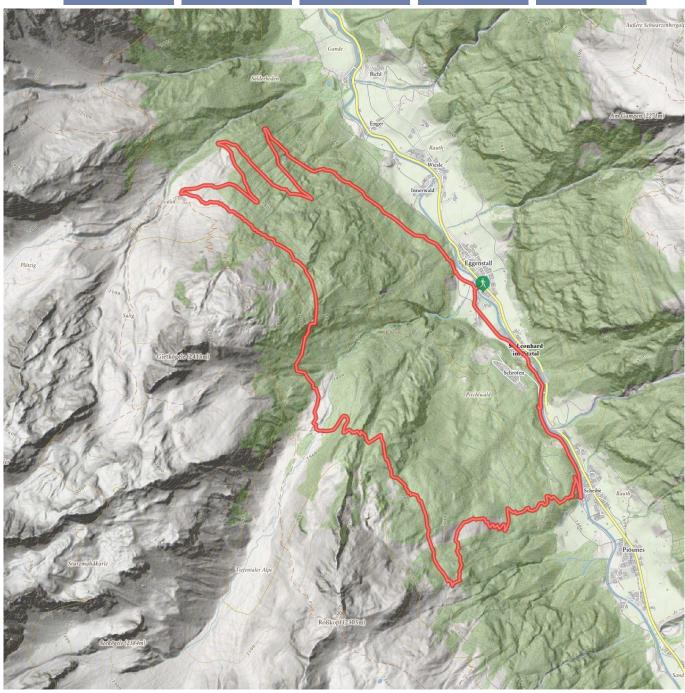




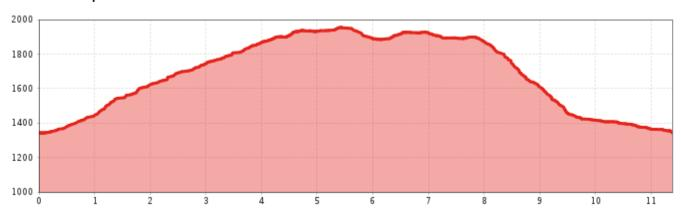








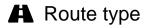
Pitztal Alpine Pasture Route





Starting point **Eggenstall**Finishing point **Eggenstall**

Path surface forest path, track



Circular hike

Getting there
Take the bus till the bus stop St. Leonhard Ghf.
Sonne Liesele.



Due to logging work, the forest roads to the Mauchelealm and Neubergalm will be closed from Saturday, 25 May until further notice.

From the starting point walk along the moderately steep agricultural road up to the beautiful catered mountain hut Neubergalm. From there, take a shaded steep path through a forest to the catered mountain hut Tiefentalalm,

set in a scenic location. The path continues behind the Alm left over a bridge to the catered mountain hut Arzler Alm. Descend on the agricultural road or via a forest path to Scheibe. Then turn left and walk along the Pitze river to return to your starting point in Eggenstall, which is an easy 30 minutes' walk away.

Impressions









