Fishpond - Schön - Jerzens

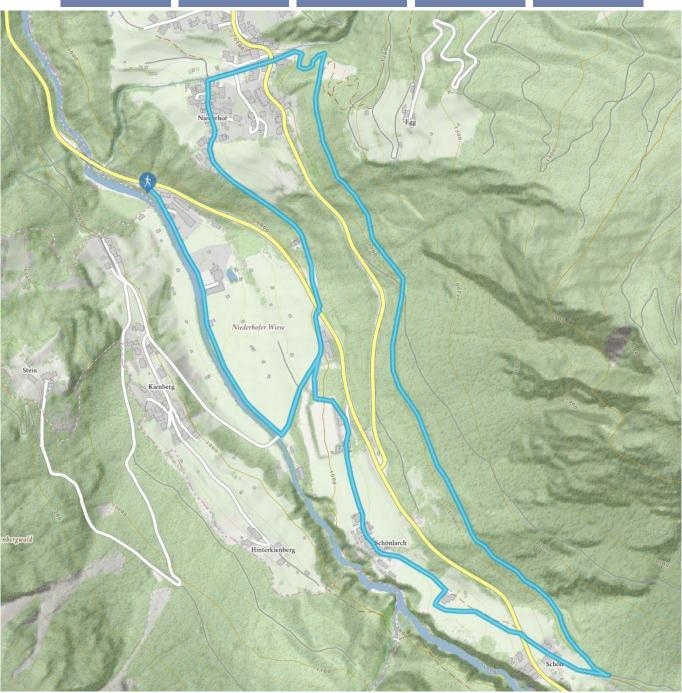




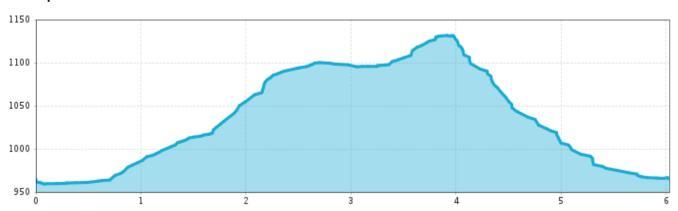








Fishpond - Schön - Jerzens





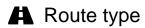
Starting point

Jerzens Fischteich (fishpond)

Finishing point

Jerzens Fischteich (fishpond)

Path surface Winter hiking path



Circular hike

Getting there
Take the bus till the bus stop Jerzens Fischteich
(fishpond).



Starting point is the shpond in Jerzens. Follow the path in the direction of Kienberg until you reach a bridge. At the bridge, the winter hiking trail forks o towards Schönlarch, follow it and continue through the district of Schön (please be careful when crossing the country road). Continue to walk on the forest path all the way to Jerzens (bus stop at the re station). Here, you may return via public bus to the shpond or you may also return via the Niederhof hamlet to the shpond (an extra 30 min walk).

Walking time: 1 hr to the bus stop at the fire station. Walking time: 1.5 hrs round trip from/to fishpond

Impressions

