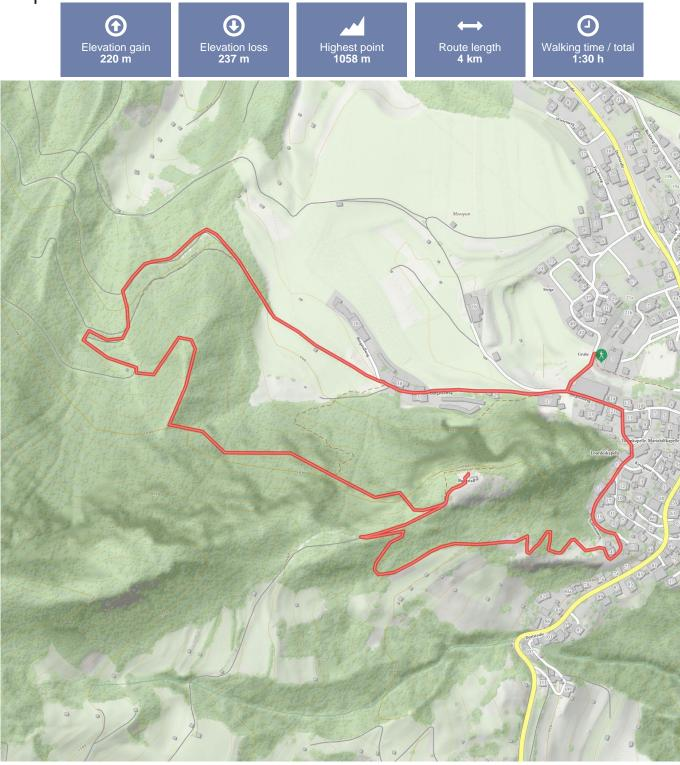
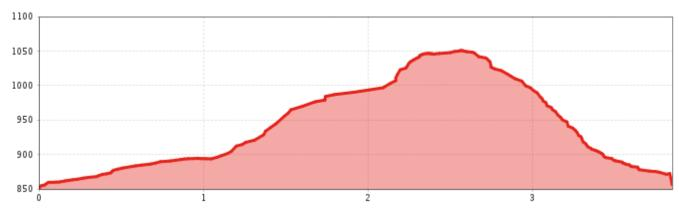
## Experience hike Adlerhorst



## Experience hike Adlerhorst

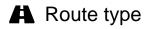


## **1** Information

Starting point Tourist information office Arzl

Finishing point
Tourist information office Arzl

Path surface asphalt, forest track, path



Circular hike

Getting there **Take the bus till the bus stop Arzl Gemeindeamt.** 



Starting point: Arzl tourist information office. This hike leads you down the stairs to the Gruabe arena and behind the fire station, then uphill to the left on the forest track in the direction of Imsterberg. Follow this path for approximately 500 m and then turn left onto a forest track in the direction of Arzl Rodelbahn (toboggan run in the winter). After a few minutes the path forks, turn left in the direction of Adlerhorst viewing platform. Continue on forest paths and over a short difficult passage (rocks, secured with fixed ropes) to reach Burgstall at the top. Past the radio mast, continue to the exit of the rocky track and then to the Adlerhorst viewing platform. At what is truly a breathtaking height, you can enjoy the view of the surrounding mountains and the track which runs directly below. The way back leads over the Burgstall, with a beautiful view of Leins and W ald villages, head left to the church of Arzl, then through the village back to the starting point.

