Circular route Mandarfen - Tieflehn

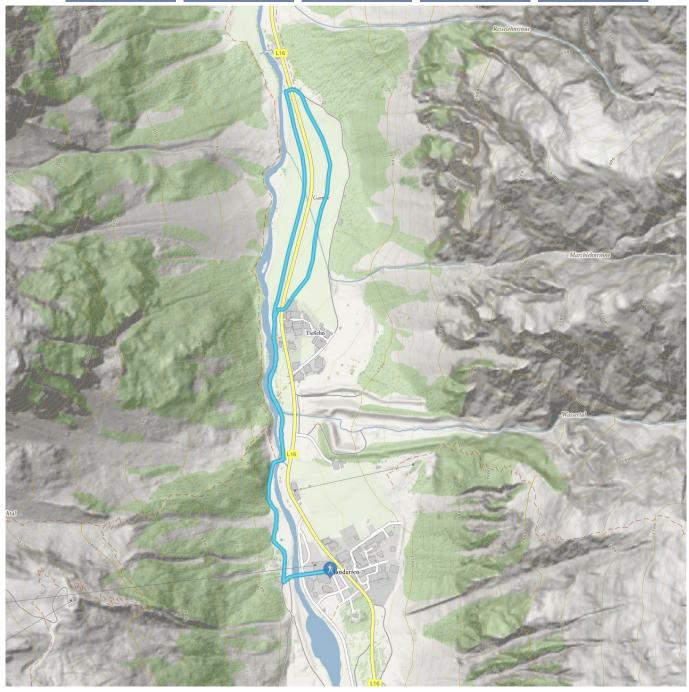




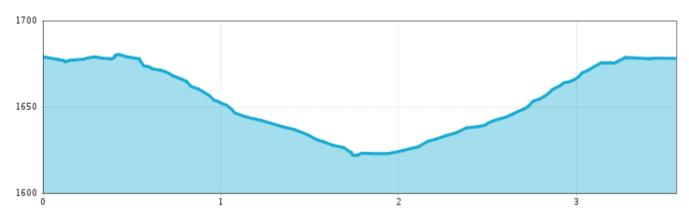








Circular route Mandarfen - Tieflehn



1 Information

Starting point

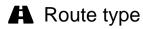
Bus stop Mandarfen

Bus stop Mandarfen

Bus stop Mandarfen

Path surface

Winterhiking path



Circular hike

Family hike

Getting there

Take the bus till the bus stop Mandarfen. For the arrival by car you can use the car park Mandarfen free of charge.



The winter hike starts at the Mandarfen-Rifflseebahn bus stop. From there, hike past the Rifflsee gondola valley station and cross the bridge. Then turn right and walk along the winter hiking trail to the next bridge. Then follow the groomed winter hiking trail in the direction of Tieflehn and from there, continue in the direction of Plangeross. Just before reaching the hamlet Plangeross, cross the main road and follow the trail on the right back to Tieflehn. There are several opportunities to take a break along this route before returning to the starting point: Siglu bar at Hotel Vier Jahreszeiten, Mittagskogel Lounge, Pitztaler Alm, Hotel Zirbenhof and Schwalbennest bar at Hotel Wildspitze.

Impressions

