Hike to Leiner Alm

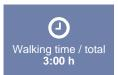






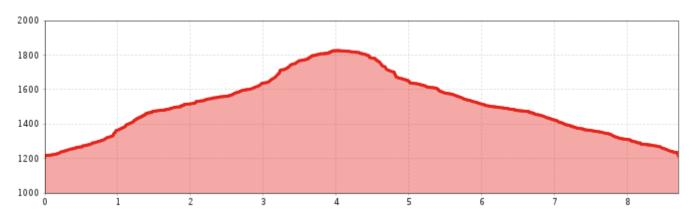






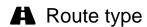


## Hike to Leiner Alm



## Information

Starting point Car park Krabichl
Finishing point Car park Krabichl
Path surface forest path, track



Circular hike

Getting there
Take the bus till the bus stop Oberleins.
Afterwards walk 10 minutes along the road till you reach the starting point Krabichl. For the arrival with the car use the car park Krabichl.



The start of the walk is at the hamlet Krabichl between Leins and Wald. Follow the forest path on the right to the next fork. Then follow the forest road in the direction of the Hilterboden Chapel. The forest road leads to a steep path up to the catered mountain hut Leiner Alm. Return via a forest road on the right of the mountain hut back down to your start in Krabichl. This tour can, of course, also be walked the opposite way around going up via the forest road and returning via the steep path.

## Impressions







