Krabichl - Leiner Alm - Sechszeiger - Kalbenalm - Krabichl

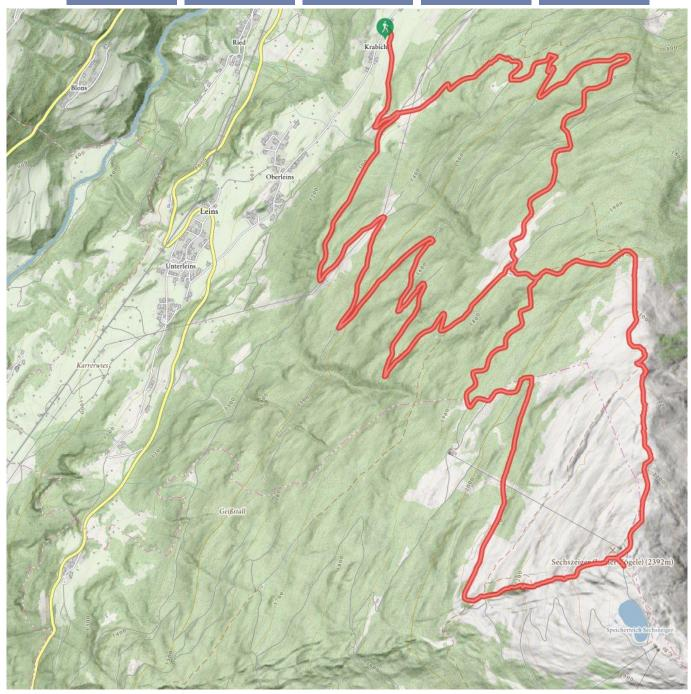










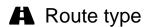



Krabichl - Leiner Alm - Sechszeiger - Kalbenalm - Krabichl



1 Information

Starting point Krabichl/Leins
Finishing point Krabichl/Leins
Path surface forest path, track





Getting there

Take the bus till the bus stop Leins Oberleins. Afterwards follow 10 Minutes the road to the starting point. For the arrival by car use the car park Krabichl.



The start of the walk is at the hamlet Krabichl between Leins and Wald. Follow the forest path on the right to the next fork. Then follow the forest road in the direction of the Hilterboden Chapel. The forest road leads to a steep path up to the catered mountain hut Leiner Alm. Just overlooking Leiner Alm a path forks off to the left in the direction of Leiner Kögele /Sechzeiger. Return from Sechzeiger down to the catered mountain huts Kalbenalm and then on to Leineralm. From there, return via a forest road back down to your starting point in Krabichl.

Impressions









