Hike to Hochaster Alm



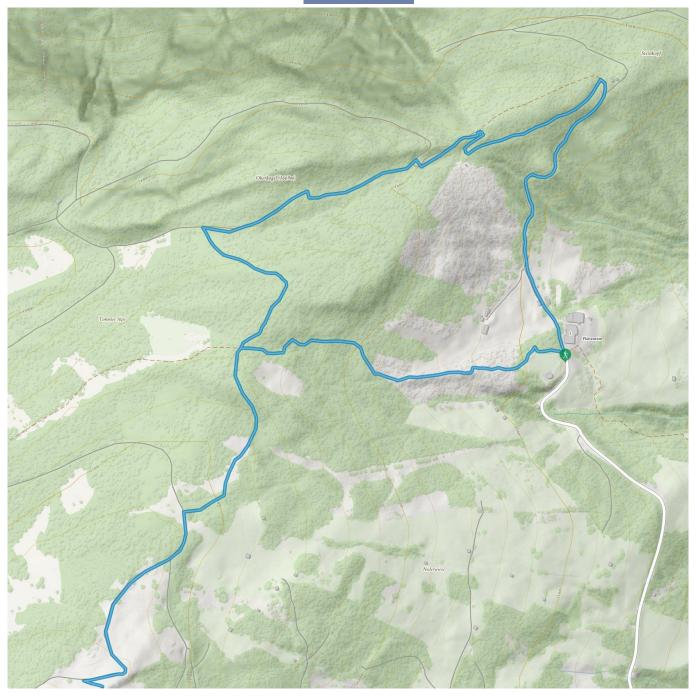




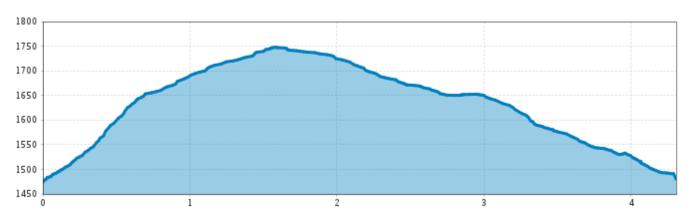








Hike to Hochaster Alm

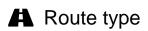


1 Information

Starting point Plattenrain

Finishing point Plattenrain

Path surface forest path, track



Circular hike

Description

Walk on a steeper path from Plattenrain to the catered mountain hut Hochaster Alm. Initially return via the same route but continue to walk on the left after the fork. The forest road leads past Timler Alm (non-catered mountain hut) back to the starting point.

Impressions







