Large hike through Jerzens village

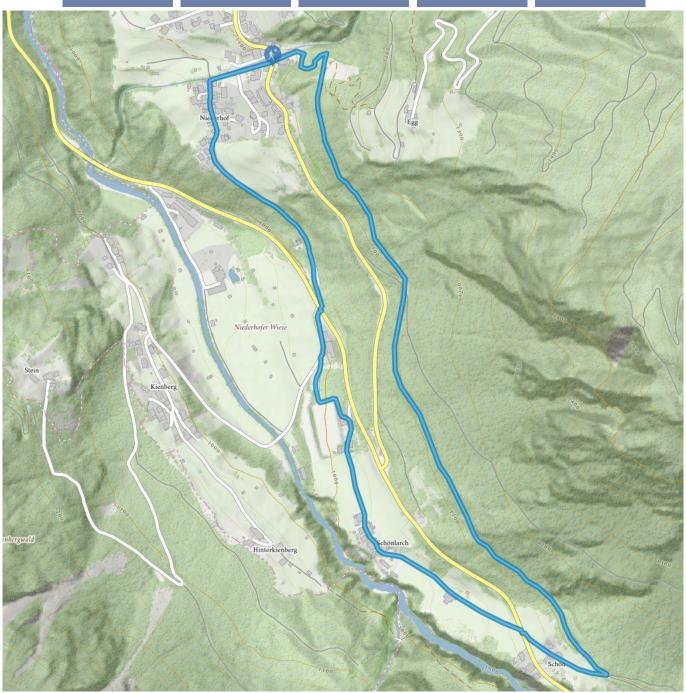




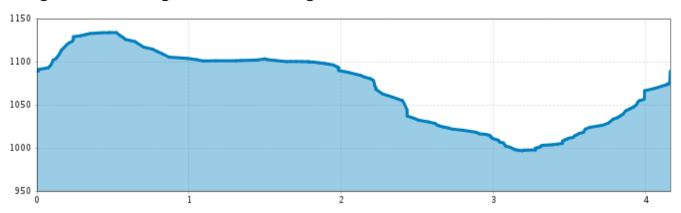








Large hike through Jerzens village

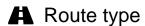


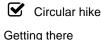
Information

Starting point Haltestelle Jerzens Feuerwehr

Finishing point Haltestelle Jerzens Feuerwehr

Path surface prepared path, asphalt





If you arrive by car, follow the road signs to Jerzens.

Public transport

Get off at the Jerzens Feuerwehr stop.

Parking

Park at the Jerzens church parking lot, about 100 meters from the starting point.



Description

The starting point is opposite the fire station, to the right of the river Mühlbach. At the beginning of the trail there is a slight ascent, most of the part there are low slopes. At the first fork follow the path on the right until you reach the hamlet of Schön. There you follow the signs (Schönlarch) and cross the Pitztaler Landesstraße. Via a path you reach the hamlet of Schönlarch. At the car dealer Reinstalder, cross the Pitztaler Landesstraße again and return to the starting point at the fire station via the hamlet "Niederhof".

Impressions

